

Block : A (RESI)

Floor Name	Total Built Up Area (Sq.mt.)	Deductions (A	rea in Sq.mt.)	Proposed FAR Area (Sq.mt.)	Total FAR Area (Sq.mt.)	Tnmt (No.)	
	Alea (Sy.mt.)	StairCase	Parking	Resi.	(39.111.)		
Terrace Floor	14.01	14.01	0.00	0.00	0.00	00	
Second Floor	69.40	11.74	0.00	57.66	57.66	00	
First Floor	69.40	11.74	0.00	57.66	57.66	01	
Ground Floor	69.40	11.74	0.00	57.66	57.66	01	
Stilt Floor	69.40	6.48	62.92	0.00	0.00	00	
Total:	291.61	55.71	62.92	172.98	172.98	02	
Total Number of Same Blocks :	1						
Total:	291.61	55.71	62.92	172.98	172.98	02	

SCHEDULE OF JOINERY:

BLOCK NAME	NAME	LENGTH	HEIGHT	NOS
A (RESI)	D2	0.76	2.10	03
A (RESI)	D1	0.90	2.10	07
A (RESI)	D	0.99	2.10	03

SCHEDULE OF JOINERY:

BLOCK NAME	NAME	LENGTH	HEIGHT	NOS
A (RESI)	V	1.20	2.10	03
A (RESI)	W1	1.21	1.20	03
A (RESI)	W	1.79	1.20	02
A (RESI)	W	1.80	1.20	27

UnitBUA Table for Block :A (RESI)

FLOOR	Name	UnitBUA Type	UnitBUA Area	Carpet Area	No. of Rooms	No. of Tenement
GROUND FLOOR PLAN	GF	FLAT	56.55	56.55	4	1
FIRST FLOOR PLAN	SPLIT	FLAT	113.10	113.10	4	1
SECOND FLOOR PLAN	SPLIT	FLAT	0.00	0.00	5	0
Total:	-	-	169.65	169.65	13	2

Block USE/SUBL	JSE Details		
Block Name	Block Use	Block SubUse	Block
A (RESI)	Residential	Plotted Resi development	Bldg upt

Required	Parking(Ta	able 7a)				
Block	Туре	SubUse	Area	Units		
Name	туре	Subose	(Sq.mt.)	Reqd.	Prop.	
A (RESI)	Residential	Plotted Resi development	50 - 225	1	-	
	Total :		-	-	-	

Parking Check (Table 7b)

Vehicle Type	Re		
	No.	Area (Sq.mt.)	
Car	2	27.50	
Total Car	2	27.50	
TwoWheeler	-	13.75	
Other Parking	-	-	
Total		41 25	

FAR & Tenement Details

Block	No. of Same Bldg	Total Built Up Area (Sq.mt.)	Deductions (Area in Sq.n	
			StairCase	Parking
A (RESI)	1	291.61	55.71	62.92
Grand Total:	1	291.61	55.71	62.92

Approval Condition

This Plan Sanction is issued subject to the following conditions :

1. Sanction is accorded for the Residential Building at 118, ATTURU VILLAGE YELAHANKA HOBLI BANGLORE NORTH, Bangalore.

a).Consist of 1Stilt + 1Ground + 2 only.

2. Sanction is accorded for Residential use only. The use of the building shall not be deviated to any other use.

3.62.92 area reserved for car parking shall not be converted for any other purpose. 4.Development charges towards increasing the capacity of water supply, sanitary and power main has to be paid to BWSSB and BESCOM if any.

5. Necessary ducts for running telephone cables, cubicles at ground level for postal services & space for dumping garbage within the premises shall be provided.

6. The applicant shall INSURE all workmen involved in the construction work against any accident / untoward incidents arising during the time of construction.

7. The applicant shall not stock any building materials / debris on footpath or on roads or on drains. The debris shall be removed and transported to near by dumping yard.

8. The applicant shall maintain during construction such barricading as considered necessary to prevent dust, debris & other materials endangering the safety of people / structures etc. in & around the site.

9. The applicant shall plant at least two trees in the premises.

10.Permission shall be obtained from forest department for cutting trees before the commencement of the work.

11.License and approved plans shall be posted in a conspicuous place of the licensed premises. The building license and the copies of sanctioned plans with specifications shall be mounted on a frame and displayed and they shall be made available during inspections.


12.If any owner / builder contravenes the provisions of Building Bye-laws and rules in force, the Architect / Engineer / Supervisor will be informed by the Authority in the first instance, warned in the second instance and cancel the registration if the same is repeated for the third time. 13. Technical personnel, applicant or owner as the case may be shall strictly adhere to the duties and responsibilities specified in Schedule - IV (Bye-law No. 3.6) under sub section IV-8 (e) to (k). 14. The building shall be constructed under the supervision of a registered structural engineer. 15.On completion of foundation or footings before erection of walls on the foundation and in the case of columnar structure before erecting the columns "COMMENCEMENT CERTIFICATE" shall be obtained.

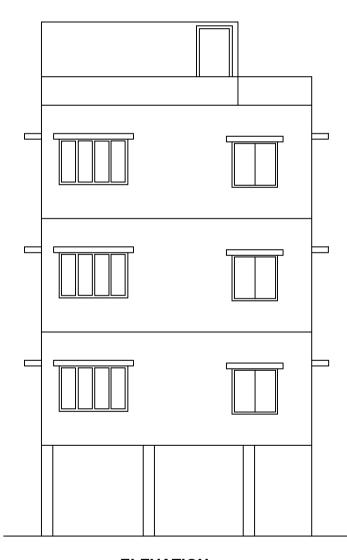
16.Drinking water supplied by BWSSB should not be used for the construction activity of the building. 17. The applicant shall ensure that the Rain Water Harvesting Structures are provided & maintained in good repair for storage of water for non potable purposes or recharge of ground water at all times having a minimum total capacity mentioned in the Bye-law 32(a). 18. If any owner / builder contravenes the provisions of Building Bye-laws and rules in force, the

authority will inform the same to the concerned registered Architect / Engineers / Supervisor in the first instance, warn in the second instance and cancel the registration of the professional if the same is repeated for the third time. 19. The Builder / Contractor / Professional responsible for supervision of work shall not shall not

materially and structurally deviate the construction from the sanctioned plan, without previous approval of the authority. They shall explain to the owner s about the risk involved in contravention of the provisions of the Act, Rules, Bye-laws, Zoning Regulations, Standing Orders and Policy Orders of the BBMP.

20.In case of any false information, misrepresentation of facts, or pending court cases, the plan sanction is deemed cancelled.





ELEVATION

Special Condition as per Labour Department of Government of Karnataka vide ADDENDUM (HosadaagiHoodike) Letter No. LD/95/LET/2013, dated: 01-04-2013 :

.Registration of Applicant / Builder / Owner / Contractor and the construction workers working in the construction site with the "Karnataka Building and Other Construction workers Welfare Board"should be strictly adhered to

2. The Applicant / Builder / Owner / Contractor should submit the Registration of establishment and list of construction workers engaged at the time of issue of Commencement Certificate. A copy of the same shall also be submitted to the concerned local Engineer in order to inspect the establishment and ensure the registration of establishment and workers working at construction site or work place. 3. The Applicant / Builder / Owner / Contractor shall also inform the changes if any of the list of workers engaged by him.

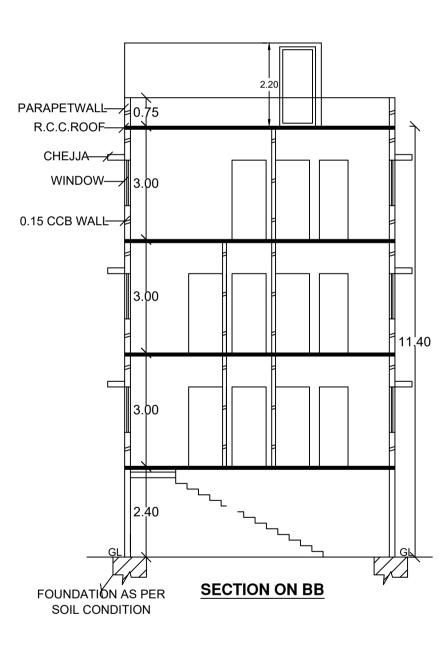
4.At any point of time No Applicant / Builder / Owner / Contractor shall engage a construction worker in his site or work place who is not registered with the "Karnataka Building and Other Construction workers Welfare Board".

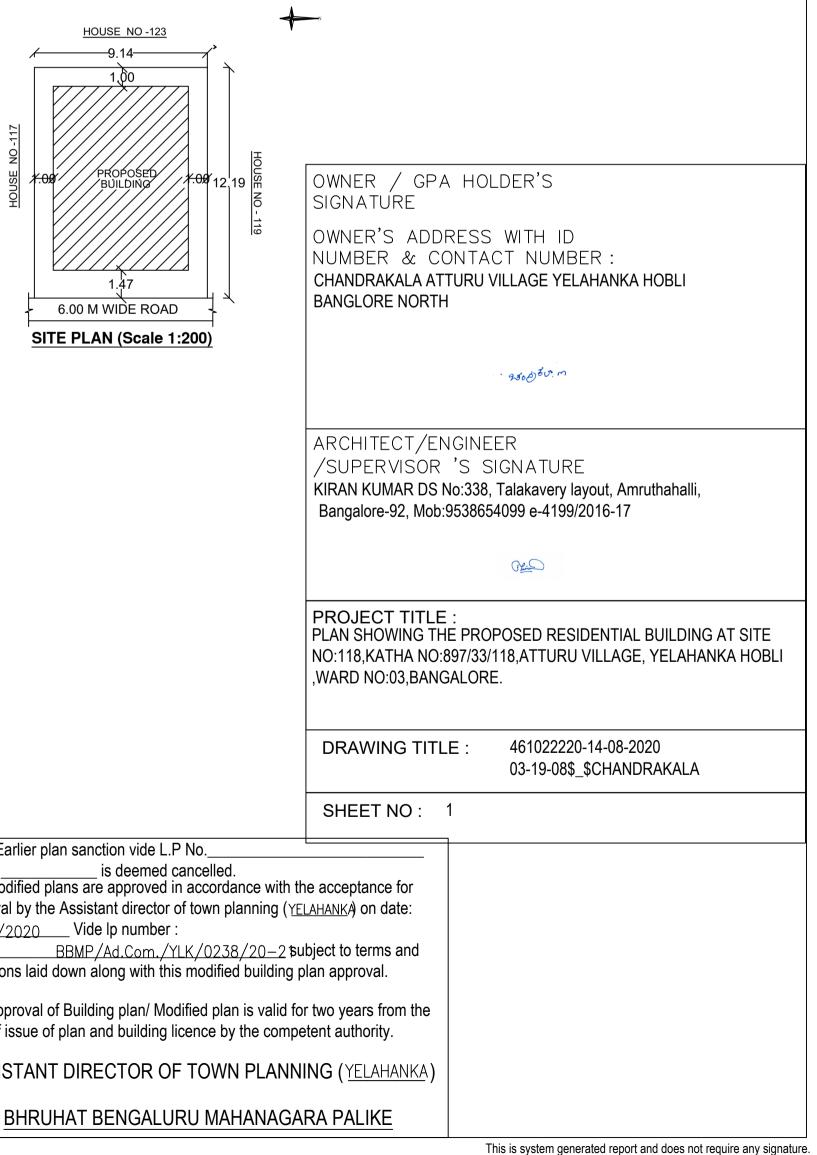
Note :

1.Accommodation shall be provided for setting up of schools for imparting education to the children o f construction workers in the labour camps / construction sites. 2.List of children of workers shall be furnished by the builder / contractor to the Labour Department

which is mandatory. 3.Employment of child labour in the construction activities strictly prohibited.

4. Obtaining NOC from the Labour Department before commencing the construction work is a must. 5.BBMP will not be responsible for any dispute that may arise in respect of property in question. 6.In case if the documents submitted in respect of property in question is found to be false or fabricated, the plan sanctioned stands cancelled automatically and legal action will be initiated.

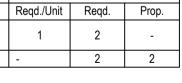


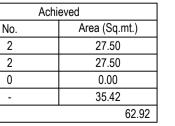


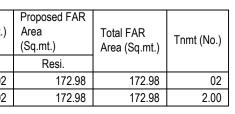
Note: Earlier plan sand dated: The modified plans are approval by the Assist 21/08/2020 Vide BBMP/ conditions laid down a
This approval of Buildi date of issue of plan a
ASSISTANT DIRE
BHRUHAT E

ck Structure Category pto 11.5 mt. Ht. R Car

Block Land Use







COARSE SAND	
40MM STONE AGGRIGATE 3.0	
CROSS SECTION OF RAIN	

VENTILATING COVER

Poly	0.00	_	Area
Coverage	0.00	:	69.40

WATER HARVESTING WELL

Accuracy of Scrutiny Report and Drawing is subject to accuracy of end-user provided data, 3rd party software/hardware/services, etc. We are not liable for any damages which may arise from use, or inability to use the Application.

AREA STATEMENT (BBMP)	VERSION NO.: 1.0.13		1	
	VERSION DATE: 26/06/2020		1	
PROJECT DETAIL:	L		1	
Authority: BBMP	Plot Use: Residential		1	
Inward_No: BBMP/Ad.Com./YLK/0238/20-21	Plot SubUse: Plotted Resi develo	opment		
Application Type: Suvarna Parvangi	Land Use Zone: Residential (Ma	in)	SCALE :	1:100
Proposal Type: Building Permission	Plot/Sub Plot No.: 118			
Nature of Sanction: NEW	Khata No. (As per Khata Extract			
Location: RING-III	Locality / Street of the property: / BANGLORE NORTH	ATTURU VILLAGE YELAHANKA HOBLI]	
Building Line Specified as per Z.R: NA				
Zone: Yelahanka				
Ward: Ward-003				
Planning District: 304-Byatarayanapua				
AREA DETAILS:		SQ.MT.	1	
AREA OF PLOT (Minimum)	(A)	111.42	1	
NET AREA OF PLOT	(A-Deductions)	111.42	1	
COVERAGE CHECK			1	
Permissible Coverage area (75.00 %)	83.56	1	
Proposed Coverage Area (6)	2.29 %)	69.40	1	
Achieved Net coverage area	(62.29 %)	69.40	1	
Balance coverage area left (12.71 %)	14.16	1	
FAR CHECK			1	
Permissible F.A.R. as per zo	ning regulation 2015 (1.75)	194.98	1	
Additional F.A.R within Ring	I and II (for amalgamated plot -)	0.00		
Allowable TDR Area (60% o	f Perm.FAR)	0.00		
Premium FAR for Plot within	Impact Zone (-)	0.00		
Total Perm. FAR area (1.75)	194.98		
Residential FAR (100.00%)	,	172.99	-	
Proposed FAR Area		172.99		
Achieved Net FAR Area (1.	55)	172.99		
Balance FAR Area (0.20)		21.99	-	
BUILT UP AREA CHECK				
Proposed BuiltUp Area		291.61	1	
Achieved BuiltUp Area		291.61	1	